

Parcel Map Review Committee Staff Report

Meeting Date: March 12, 2015

Subject: Parcel Map Case Number: PM15-006

Applicant: Jauron Family, LLC

Agenda Item Number: 7C

Project Summary: Divide one parcel of ±2.47 acres into four parcels of 13,222

square feet; 14,529 square feet; 17,031 square feet and 62,963

square feet

Recommendation: Approval with Conditions

Prepared by: Roger Pelham, Senior Planner

Washoe County Community Services Department

Division of Planning and Development

Phone: 775.328.3622

E-Mail: rpelham@washoecounty.us

Description

Parcel Map Case Number PM15-006 (Jauron Family) – To divide one parcel of ±2.47 acres into four parcels of 13,222 square feet; 14,529 square feet; 17,031 square feet and 62,963 square feet.

Applicant/Property Owner: Jauron Family, LLC

Attn: Ron Schnieder 8873 Creekstone Circle Auburn, CA 95747

Location: 5160 Carol Drive, approximately 350 feet south of

its intersection with 2nd Avenue in the Sun Valley

area

Assessor's Parcel Number: 085-852-14
Parcel Size: ±2.47 acres

Master Plan Category: Suburban Residential (SR)

• Regulatory Zone: Medium Density Suburban (MDS)

Area Plan: Sun Valley

Development Code: Authorized in Article 606, Parcel Maps

Commission District: 3 – Commissioner Jung

Section/Township/Range: Section 19, T20N, R20E, MDM,

Washoe County, NV

Staff Report Contents

Parcel Map	3
Vicinity Map	4
Site Plan	5
Tentative Parcel Map Evaluation	6
Sun Valley Area Plan Modifiers	6
Development Information	6
Reviewing Agencies	6
Recommendation	8
Review Criteria	8
Appeal Process	9
Exhibits Contents	
Conditions of Approval	Exhibit A
Agency Comment Letters	Exhibit B
Project Application	Exhibit C

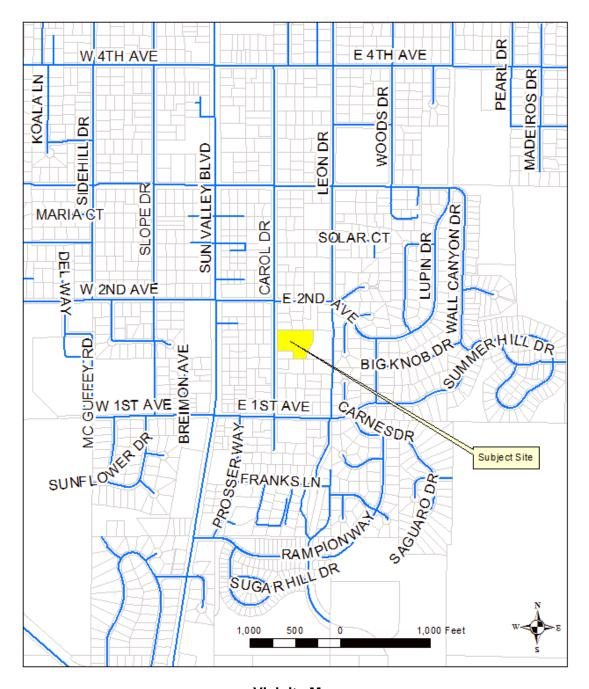
Parcel Map

The purpose of a parcel map is to allow for the creation of subdivisions, merger and resubdivision of existing lots, and common-interest communities consisting of four or fewer parcels pursuant to Washoe County Development Code, Article 606, Parcel Maps. A tentative parcel map must be submitted to the Planning and Development Division for the purpose of review prior to or concurrent with the final parcel map. Every tentative parcel map must be prepared by a professional land surveyor. The parcel map process exists to establish reasonable standards of design and procedures for subdividing in order to further the orderly layout and use of land and insure proper legal descriptions and monumenting of subdivided land. Additionally, the process helps to safeguard the public health, safety and general welfare by establishing minimum standards of design and development for any land division platted in the unincorporated area of Washoe County. If the Washoe County Parcel Map Review Committee grants an approval of the tentative parcel map, that approval is subject to Conditions of Approval. Conditions of Approval are requirements that may need to be completed during different stages of the proposed project. Those stages are typically:

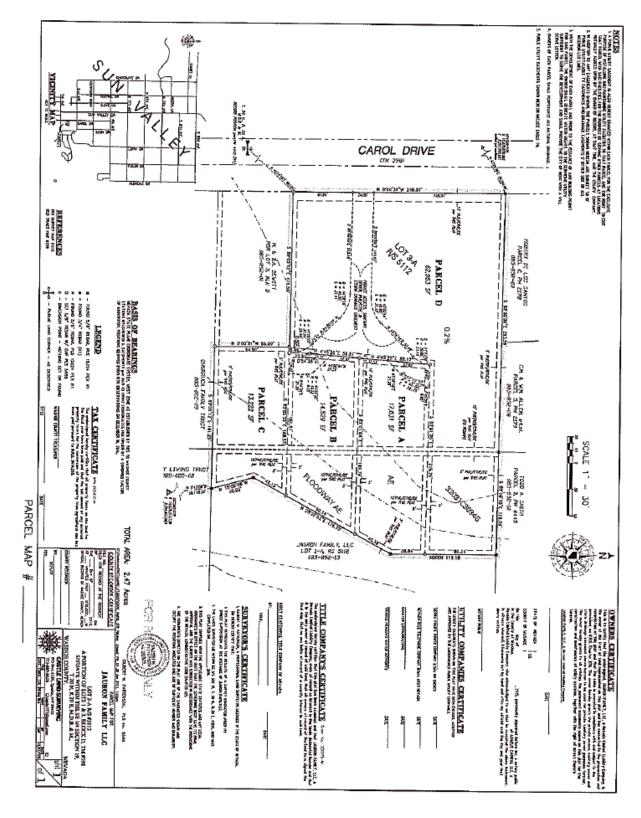
- Prior to recordation of a final map.
- Prior to obtaining a final inspection and/or a certificate of occupancy on a structure.
- Prior to the issuance of a business license or other permits/licenses.
- Some Conditions of Approval are referred to as "Operational Conditions". These conditions must be continually complied with for the life of the project.
- Within 22 months from the date of approval of the tentative parcel map, the applicant must file a final parcel map along with any required supporting materials with the Planning and Development Division and the County Engineer showing that all conditions imposed by the Washoe County Parcel Map Review Committee have been met. Approval or conditional approval of a tentative parcel map imposes no obligation on the part of the Director of Planning & Development Division or the Board of County Commissioners to approve the final parcel map or to accept any public dedication shown on the tentative or final parcel map. Failure to submit a complete final parcel map and pay the required fees within the two year time period shall cease any further action on the map and shall render the tentative parcel map as expired.

The Conditions of Approval for Parcel Map Case Number PM15-006 is attached to this staff report and will be included with the Action Order.

Staff Report Date: 2/20/2015



Vicinity Map



Site Plan

Tentative Parcel Map Evaluation

Regulatory Zone: Medium Density Suburban

Maximum Lot Potential: 7

Number of Lots on Parcel Map: 4

Minimum Lot Size Required: 12,000 square feet
Minimum Lot Size on Parcel Map: 13,222 square feet

Minimum Lot Width Required: 80 feet
Minimum Lot Width on Parcel Map: 80.18 feet

The tentative parcel map meets all minimum requirements for the Medium Density Suburban regulatory zone.

<u>Development Suitability Constraints:</u> The Sun Valley Area Plan Development Suitability Map, a part of the Sun Valley Area Plan, identifies the subject parcel as most suitable for development, with the exception of a strip of flood zone across the eastern boundary of the parcel.

Hydrographic Basin: The subject parcel is within the Sun Valley Hydrographic Basin.

The subject parcel is inside the Truckee Meadows Service Area (TMSA).

Sun Valley Area Plan Modifiers

There are no Sun Valley Area Plan modifiers that are particularly applicable to the parcel map request.

Development Information

The subject parcel is developed with a single family dwelling. The required setbacks for the Medium Density Suburban zone are 20 feet for front and rear yard setbacks and eight (8) feet for the side yard setbacks. The single-family dwelling and all structures meet the abovementioned setbacks.

Reviewing Agencies

The following agencies received a copy of the project application for review and evaluation.

- Nevada State Environmental Protection
- Washoe County Community Services Department
 - Planning and Development Division
 - Engineering
 - o Roads
 - o Sewer
 - County Surveyor
- Washoe County Sheriff's Office
- Washoe County Health District
 - Air Quality Management Division
 - Environmental Health Services Division

Staff Report Date: 2/20/2015

- Truckee Meadows Fire Protection District
- Regional Transportation Commission
- Sun Valley General Improvement District

Four out of the 12 above listed agencies/departments provided comments and/or recommended conditions of approval in response to their evaluation of the project application. A **summary** of each agency's comments and/or recommended conditions of approval and their contact information is provided. The Conditions of Approval document is attached to this staff report and will be included with the Action Order. Washoe County Planning and Development requires that the final map be in substantial compliance with all plans and documents submitted with the tentative parcel map.

Contact: Roger Pelham, 328-3622, rpelham@washoecounty.us

 Washoe County Engineering requires several technical corrections to the tentative parcel map.

Contact: Mike Gump, 328-2041, mgump@washoecounty.us

• <u>Washoe County Health District</u> requires certain maintenance on the drainage and that the tentative parcel map be served by public water and sewer systems.

Contact: Jim Shaffer, 328-2434, jshaffer@washoecounty.us

• <u>Truckee Meadows Fire Protection District</u> requires that the tentative parcel map meet all requirements of the Fire Code.

Contact: Amy Ray, 326-6000, aray@fmfpd.us

Staff Comment on Required Findings

Washoe County Development Code, Section 110.606.30 (i) of Article 606, Parcel Maps, requires that all of the following findings be made to the satisfaction of the Washoe County Parcel Map Review Committee before granting approval of the request. Staff has completed an analysis of the application and has determined that the proposal is in compliance with the required findings as follows.

- 1) General improvement considerations for all parcel maps including, but not limited to:
 - a) Environmental and health laws and regulations concerning water and air pollution, the disposal of solid waste, facilities to supply water, community or public sewage disposal and, where applicable, individual systems for sewage disposal.
 - <u>Staff Comment</u>: The proposed map has been reviewed by Health District and appropriate conditions of approval have been provided.
 - b) The availability of water which meets applicable health standards and is sufficient for the reasonably foreseeable needs of the subdivision.
 - <u>Staff Comment</u>. The resultant parcels will be served by a community sewer system.
 - c) The availability and accessibility of utilities.
 - Staff Comment: Utility infrastructure is available on, and adjacent to, the site.
 - d) The availability and accessibility of public services such as schools, police and fire protection, transportation, recreation and parks.

Staff Report Date: 2/20/2015

<u>Staff Comment</u>: These applications were reviewed by all interested agencies and appropriate conditions of approval from those agencies have been included with the recommendation.

Staff Report Date: 2/20/2015

- e) Conformity with the zoning ordinances and master plan.
 - <u>Staff Comment</u>: Lot size and residential density of the proposed map is in conformance with the zoning and master plan.
- f) General conformity with the governing body's master plan of streets and highways.
 - <u>Staff Comment</u>: The proposed development will be served by existing paved public roadways.
- g) The effect of the proposed subdivision on existing public streets and the need for new streets or highways to serve the subdivision.
 - <u>Staff Comment</u>: The proposed development will be served by existing paved public roadways.
- h) Physical characteristics of the land such as floodplain, slope and soil.
 - <u>Staff Comment</u>: The land is designated as "most suitable" for development in the master plan.
- i) The recommendations and comments of those entities reviewing the tentative parcel map pursuant to NRS 278.330 and 278.348, inclusive.
 - <u>Staff Comment</u>: All recommended conditions of approval have been included in the proposed conditions of approval.
- j) The availability and accessibility of fire protection including, but not limited to, the availability and accessibility of water and services for the prevention and containment of fires including fires in wild lands.
 - <u>Staff Comment</u>. The map has been reviewed by the Truckee Meadows Fire Protection District and conditions of approval have been included
- k) Community antenna television (CATV) conduit and pull wire.
 - Staff Comment: Utility easements are proposed to service all lots.
- I) Recreation and trail easements.
 - <u>Staff Comment</u>: Recreation and trail easements are not proposed to be established as part of the proposed map.

Recommendation

Those agencies which reviewed the application, recommended conditions in support of approval of the tentative parcel map. Therefore, after a thorough analysis and review, Parcel Map Case Number PM15-006 is being recommended for approval with conditions. Staff offers the following motion for the Parcel Map Review Committee's consideration.

Review Criteria

I move that, after giving reasoned consideration to the information contained within the staff report and the information received during the public meeting, that the Washoe County Parcel Map Review Committee approve Parcel Map Case Number PM15-006 for Jauron Family, which has determined that the following criteria is or will be adequately provided for pursuant to Washoe County Development Code, Section 110.606.30: General improvement considerations for all parcel maps including, but not limited to:

- a) Environmental and health laws and regulations concerning water and air pollution, the disposal of solid waste, facilities to supply water, community or public sewage disposal and, where applicable, individual systems for sewage disposal;
- b) The availability of water which meets applicable health standards and is sufficient for the reasonably foreseeable needs of the subdivision;
- c) The availability and accessibility of utilities;
- d) The availability and accessibility of public services such as schools, police and fire protection, transportation, recreation and parks;
- e) Conformity with the zoning ordinances and master plan;
- f) General conformity with the governing body's master plan of streets and highways;
- g) The effect of the proposed subdivision on existing public streets and the need for new streets or highways to serve the subdivision;
- h) Physical characteristics of the land such as floodplain, slope and soil;
- i) The recommendations and comments of those entities reviewing the tentative parcel map pursuant to NRS 278.330 and 278.348, inclusive;
- j) The availability and accessibility of fire protection including, but not limited to, the availability and accessibility of water and services for the prevention and containment of fires including fires in wild lands;
- k) Community antenna television (CATV) conduit and pull wire; and
- Recreation and trail easements.

Appeal Process

For 30 days following the notification of decision, the decision of the Parcel Map Review Committee may be appealed to the Board of County Commissioners.

Staff Report xc: Applicant/Property Owner: Jauron Family, LLC, attn.: Ron Schnieder,

8873 Creekstone Circle, Auburn, CA 95747

Staff Report Date: 2/20/2015

Representatives: Castle Land Surveying, attn.: Gil Patterson,

PO Box 1139, Sparks, NV 89432



Conditions of Approval Parcel Man Case Number PM15-006

The tentative parcel map approved under Parcel Map Case Number PM15-006 shall be carried out in accordance with the Conditions of Approval granted by the Washoe County Parcel Map Review Committee on March 12, 2015. Conditions of Approval are requirements placed on a permit or development by each reviewing agency. These Conditions of Approval may require submittal of documents, applications, fees, inspections, amendments to plans, and more. These conditions do not relieve the applicant of the obligation to obtain any other approvals and licenses from relevant authorities required under any other act.

Unless otherwise specified, all conditions related to the approval of this tentative parcel map shall be met or financial assurance must be provided to satisfy the conditions of approval prior to the recordation of a final parcel map. The agency responsible for determining compliance with a specific condition shall determine whether the condition must be fully completed or whether the applicant shall be offered the option of providing financial assurance. agreements, easements, or other documentation required by these conditions shall have a copy filed with the County Engineer and the Planning and Development Division.

Compliance with the Conditions of Approval related to this tentative parcel map is the responsibility of the applicant, his/her successor in interest, and all owners, assignees, and occupants of the property and their successors in interest. Failure to comply with any of the conditions imposed in the approval of the tentative parcel map may result in the institution of revocation procedures.

Washoe County reserves the right to review and revise the Conditions of Approval related to this tentative parcel map should it be determined that a subsequent license or permit issued by Washoe County violates the intent of this approval.

For the purpose of conditions imposed by Washoe County, "may" is permissive and "shall" or "must" is mandatory.

Conditions of Approval are usually complied with at different stages of the proposed project. Those stages are typically:

- Prior to recordation of a final map.
- Prior to obtaining a final inspection and/or a certificate of occupancy.
- Prior to the issuance of a business license or other permits/licenses.
- Some "Conditions of Approval" are referred to as "Operational Conditions". These conditions must be continually complied with for the life of the project.

The Washoe County Commission oversees many of the reviewing agencies/departments with the exception of the following agencies.

The DISTRICT BOARD OF HEALTH, through the Washoe County Health District, has jurisdiction over all public health matters in the Health District. Any conditions set by the Health District must be appealed to the District Board of Health

- The RENO-TAHOE AIRPORT AUTHORITY is directed and governed by its own Board. Therefore, any conditions set by the Reno-Tahoe Airport Authority must be appealed to their Board of Trustees.
- The REGIONAL TRANSPORTATION COMMISSION (RTC) is directed and governed by its own board. Therefore, any conditions set by the Regional Transportation Commission must be appealed to that Board.
- The NEVADA DEPARTMENT OF TRANSPORTATION (NDOT) is directed and governed by its own board. Therefore, any conditions set by the Nevada Department of Transportation must be appealed to that Board.

FOLLOWING ARE CONDITIONS OF APPROVAL REQUIRED BY THE REVIEWING AGENCIES. EACH CONDITION MUST BE MET TO THE SATISFACTION OF THE ISSUING AGENCY.

Washoe County Community Services Department

1. The following conditions are requirements of the Planning and Development Division, which shall be responsible for determining compliance with these conditions.

Contact: Roger Pelham, Senior Planner, 775.328.3622, rpelham@washoecounty.us

- a. The final map shall be in substantial compliance with all plans and documents submitted as part of this tentative parcel map application, and with any amendments imposed by the Parcel Map Review Committee. All documentation necessary to satisfy the conditions noted below shall accompany the final map when submitted to the County Engineer and the Planning and Development Division.
- b. The applicant shall comply with all the conditions of approval and shall submit a final map for signature by the Director of the Planning and Development Division within 22 months from the date of approval by the Parcel Map Review Committee. Each agency responsible for imposing conditions may determine whether its conditions must be fully completed or whether the applicant shall be offered the option of providing financial assurances as a means of assuring compliance.
- c. The final map shall contain the following jurat:

DIRECTOR OF PLANNING AND DEVELOPMENT CERTIFICATE

THE FINAL PARCEL MAP CASE NO. PM15-006 MEETS ALL APPLICABLE STATUTES, ORDINANCES AND CODE PROVISIONS; IS IN SUBSTANTIAL CONFORMANCE WITH THE TENTATIVE MAP AND ITS CONDITIONS, WHICH ARE INCORPORATED HEREIN BY THIS REFERENCE, AND THOSE CONDITIONS HAVE BEEN SATISFIED FOR RECORDATION OF THIS MAP. THE OFFER(S) OF DEDICATION IS (ARE) REJECTED AT THIS TIME, BUT WILL REMAIN OPEN IN ACCORDANCE WITH NEVADA REVISED STATUTES CHAPTER 278.

THIS FINAL MAP IS APPROVED AND ACCEPTE	D THIS DAY OF
, 20, BY THE DIRECT	OR OF PLANNING AND
DEVELOPMENT OF WASHOE COUNTY, NEVADA	, IN ACCORDANCE WITH
NEVADA REVISED STATUTES 278.471 THROUGH	278.4725.

WILLIAM WHITNEY, DIRECTOR, PLANNING AND DEVELOPMENT DIVISION

- d. Any regulations, procedures, and conditions adopted by the Washoe County Health District must be met prior to recordation of a final map.
- e. The applicant shall provide verification to the Planning and Development Division that all conditions from the Truckee Meadows Fire Protection District have been satisfied.
- f. The applicant has indicated that the proposed improvements will not exceed the major grading thresholds that require a special use permit. If the final construction drawings for the map include grading that exceeds the *Major Grading Permit Thresholds* listed in Article 438 Grading Standards, the applicant shall apply for a special use permit for grading; and if approved, may be delayed up to three months processing time. In addition, all related standards within the Washoe County Development Code shall be met on the construction drawings. Compliance shall be determined by the Planning and Development Division.
- g. The approval for this tentative parcel map does not include improvements for driveways to building pads. Grading for access to building pads, if they exceed the criteria stated in the previous condition, shall require a special use permit. Compliance shall be determined by the Planning and Development Division.

Washoe County Engineering and Capital Projects

2. The following conditions are requirements of the Engineering and Capital Projects, which shall be responsible for determining compliance with these conditions.

Contact: Mike Gump, PLS, 775.325.8033, mgump@washoecounty.us

- a. Provide exhibit of how a house and garage can be placed on Parcels B and C meeting setbacks and be outside of the floodway and outside the existing 10' PUE.
- b. Add Community Development Certificate.
- Add a Water Rights Dedication Certificate.
- d. Add the FEMA floodplains and floodways to the map. No structures or development allowed in the floodway.
- e. Add the following note to the map: Any structures within a FEMA flood zone must comply with the Washoe County Development Code Article 416.
- f. Remove debris from the proposed division.
- g. Any access way shall be upgraded to a gravel road that will allow emergency vehicle travel, issuance of a building permit and take drainage into consideration. Submit plans for review and approval.
- h. Comply with the conditions of the Washoe County technical check for this map.
- i. All private driveway approaches onto County roadways for two (2) residences or less shall be constructed in accordance with Washoe County Standard Details Drawings W-5.1, W-5.2, or W-5.3, whichever applies.

Washoe County Health District

3. The following conditions are requirements of Washoe County Health District, which shall be responsible for determining compliance with these conditions. The District Board of Health has jurisdiction over all public health matters in Washoe County Health District. Any conditions set by Washoe County Health District must be appealed to the District Board of Health.

Contact: Jim Shaffer, 775.328.2434, <u>jshaffer@washoecounty.us</u> and Chris Anderson, 775.328.2434, canderson@washoecounty.us

- a. District Health will require the placement of a culvert pipe beneath the chain link fence that crosses the existing channel. Currently the buildup of debris alongside the chain link fence blocks the flow of water. The buildup of debris will need to be removed from this section of the channel (040.022).
- b. Within two weeks of the approval of the parcel map a scheduled compliance inspection is required for the above condition
- c. The following note shall be added to the Parcel Map: "All parcels shall be served by Public Water and Public Sewer."

Truckee Meadows Fire Protection District

4. The following conditions are requirements of the Truckee Meadows Fire Protection District, which shall be responsible for determining compliance with these conditions.

Contact: Amy Ray, 775.326.6000, aray@tmfpd.us

a. All parcels are subject to the requirements of Washoe County Code 60, which will include access to the parcels and fire suppression water requirements.

*** End of Conditions ***

Parcel Map Case Number PM15-006 Page 4 of 4



Washoe County COMMUNITY SERVICES DEPARTMENT

Engineering and Capital Projects

INTEROFFICE MEMORANDUM

PARCEL MAP REVIEW

DATE: February 18, 2015

TO: Department of Community Services, Roger Pelham

FROM: Mike Gump, PLS, Engineering Division

SUBJECT: Parcel Map for: Jauron Family LLC

Parcel Map Case No.: PM15-006

APN: 085-852-14 Review Date: 02/18/2015

Existing Zoning/Land Use Designation:

The Engineering Division has reviewed the subject parcel map and the following conditions must be successfully completed prior to final approval of this application by the Engineering Division.

- Provide exhibit of how a house and garage can be placed on Parcels B and C meeting setbacks and be outside of the floodway and outside the existing 10' PUE.
- 2. Add Community Development Certificate.
- 3. Add a Water Rights Dedication Certificate.
- Add the FEMA floodplains and floodways to the map. No structures or development allowed in the floodway.
- Add the following note to the map: Any structures within a FEMA flood zone must comply with the Washoe County Development Code Article 416.
- 6. Remove debris from the proposed division.
- Any access way shall be up graded to a gravel road that will allow emergency vehicle travel, issuance of a building permit and take drainage into consideration. Submit plans for review and approval.
- 8. Comply with the conditions of the Washoe County technical check for this map.
- All private driveway approaches onto County roadways for two (2) residences or less shall be constructed in accordance with Washoe County Standard Details Drawings W-5.1, W-5.2, or W-5.3, whichever applies.
- 10. Grant easements for snow storage and signage along Carol Drive.



WASHOE COUNTY HEALTH DISTRICT



February 19, 2015

Roger Pelham, Senior Planner Washoe County Community Services Planning and Development Division PO Box 11130 Reno, NV 89520-0027

RE: Parcel Map for Jauron Family LLC; APN 085-852-14

Parcel Map PM15-006

Dear Mr. Pelham:

The Washoe County Health District, Environmental Health Services Division has reviewed the above referenced project. Approval by this Division is subject to the following condition:

- The following note shall be added to the Parcel Map:
 - a. All parcels shall be served by Public Water and Public Sewer.

If you have any questions regarding the foregoing, please call me at 328-2632.

Sincerely,

Chris Anderson, P.E. Registered Engineer Environmental Health Services

CAWR:ca

Cc: Gil Patterson, PLS – Castle Land Surveying



Washoe County Health District



ENVIRONMENTAL HEALTH SERVICES DIVISION

Washoe County Community Development C/O Roger Pelham 1001 E Ninth St. Reno, NV 89512 February 24, 2015

Dear Roger,

After having reviewed the parcel map request from the Jauron Family (PM15-0006), please be advised of the following.

- District Health will require the placement of a culvert pipe beneath the chain link fence that
 crosses the existing channel. Currently the buildup of debris alongside the chain link fence
 blocks the flow of water. The buildup of debris will need to be removed from this section of
 the channel (040.022).
- Within two weeks of the approval of the parcel map a scheduled compliance inspection is required for the above condition.

If there are any questions concerning the aforementioned vector-planning conditions as it relates to environmental health, please call us at 785-4599.

Sincerely,

J. L. Shaffer
Program Coordinator/Planner
Vector-Borne Diseases Program
Environmental Health Division





Tim Leighton Deputy Fire Chief

Charles A. Moore Fire Chief

February 17, 2015

Washoe County Community Services Department 1001 East Ninth Street Reno, NV 89512

Re: Parcel Map Case No. PM15-006- Jauron Family

The Truckee Meadows Fire Protection District (TMFPD) will approve the parcel map, providing the following information and conditions:

 All parcels are subject to the requirements of Washoe County Code 60, which will include access to the parcels and fire suppression water requirements

Please contact me with any questions at (775) 326-6005.

Thank you,

Amy Ray Fire Marshal

TRUCKEE MEADOWS FIRE PROTECTION DISTRICT

1001 E. Ninth St. Bldg D 2nd Floor • Reno, Nevada 89512 • PO Box 11130 • Reno, Nevada 89520 Office 775.326.6000 Fax 775.326.6003



Exhibit C

Washoe County Development Application

Your entire application is a public record. If you have a concern about releasing personal information, please contact Planning and Development staff at 775.328.3600.

Project Information	,	Staff Assigned Case No.:	115-006	
Project Name: PARCEL MAP for JAURON FA	AMILY LLC			
Project Divide a 2.47 acre Description:	parcel into 4 lots			
Project Address: 5160 Carol D	rive			
Project Area (acres or square fe	et): 2.47 acres			
Project Location (with point of re Southeast Sun Valley approxim		s streets AND area locator): n Valley Blvd between E. 1st Ave	and E. 2nd Ave	
Assessor's Parcel No.(s):	Parcel Acreage:	Assessor's Parcel No(s):	Parcel Acreage:	
085-852-14	2.47 acres			
Section(s)/Township/Range: Se				
Indicate any previous Washo Case No.(s).	e County approval	s associated with this applicat	ion:	
	Information (atta	tach additional sheets if necessary)		
Property Owner:		Professional Consultant:		
Name: Jauron Family LLC		Name: CASTLE LAND SURVE	YING	
Address: 8873 Creekstone Circ	ele	Address: POB 1139		
Auburn, CA	Zip: 95747	Sparks, NV	Zip: 89432	
	Fax:	Phone: 775-689-8620	Fax:	
Email: RSCHNEIDERCONST@	AOL.COM	Email: castle777@gmail.com		
Cell: 775-230-1511	Other:	Cell: 775-224-2352	Other:	
Contact Person: Ron Schneide	r	Contact Person: Gil Patterson		
Applicant/Developer:		Other Persons to be Contacted:		
Name: Same as Property Owner	∍r	Name:		
Address:	*	Address:		
	Zip:		Zip:	
Phone:	Fax:	Phone:	Fax:	
Email:		Email:		
Cell:	Other:	Cell:	Other:	
Contact Person:		Contact Person:		
	For Office	Use Only		
Date Received:	Initial:	Planning Area:		
County Commission District:		Master Plan Designation(s):		
CAB(s):		Regulatory Zoning(s):		

Tentative Parcel Map Application Supplemental Information

(All required information may be separately attached)

Chapter 110 of the Washoe County Code is commonly known as the Development Code. Specific references to tentative parcel maps may be found in Article 606, Parcel Maps.

rere	erences to tentative parcel maps may be found in Article 606, Parcel Maps.
1.	What is the location (address or distance and direction from nearest intersection)?

5160 Carol Drive - Southeast Sun Valley approximately 1/4 e between E. 1st Ave and E. 2nd Ave	east of Sun Valley Blvd

a. Please list the following:

APN of Parcel	Land Use Designation	Existing Acres
085-852-14	MDS	2.47

2. Please describe the existing conditions, structures, and uses located at the site:

The site is cur	rently vacant	: - all existir	ng structures	s have been i	removed	, ,,,,,,,,,,,,,,,,,,,,,,,,,,,,,,,,,,,,,

3. What are the proposed lot standards?

	Parcel 1	Parcel 2	Parcel 3	Parcel 4
Minimum Lot Area	12,000 SF	12,000 SF	12,000 SF	12,000 SF
Minimum Lot Width	80	80	80	80

		aterials that are requir					
	<u> </u>	Yes				J No	
5.	Uti	lities:					
	а	. Sewer Service		SUN	VALLE'	/ IMPROVEMENT	DISTRICT
	b	. Electrical Service/G	enerator	NV E	NERGY		
	C.	. Water Service		SUN	VALLE,	/ IMPROVEMENT	DISTRICT
6.	Ple ma	ease describe the soup:	urce of the	e water	facilities	necessary to serve t	he proposed tentative parce
	a.	Water System Type	:				
		☐ Individual well:	\$				
		☐ Private water	Provid	ler:			
		Public water	Provid	ler:	SUN V	ALLEY IMPROVE	MENT DISTRICT
	b.	Available:					
		☑ Now		1-3 yea	rs	☐ 3-5 years	☐ 5+ years
	C.	Washoe County Cap	ital Impro	vement	s Program	project?	
		☐ Yes			E	1 No	
7.		at sewer services are Sewage System Typ Individual septi	e:	y to acc	commodat	e the proposed tenta	tive parcel map?
		☑ Public system	Provid	er:	SUN VA	ALLEY IMPROVE	MENT DISTRICT
	b.	Available:					
		☑ Now		1-3 year	's	☐ 3-5 years	☐ 5+ years
	c.	Washoe County Cap	ital Improv	vements	s Program	project?	
		☐ Yes			<u>_</u>	l No	
8.	Plea	luirements, requires t	he dedica	tion of v	water righ	ts to Washoe County	Water and Sewer Resource when creating new parcels wilable should dedication be
	a.	Permit #				acre-feet per year	
		b. Certificate #				acre-feet per year	
	b.	Oertificate #					
		Surface Claim #				acre-feet per year	

	e.	Title of f	those riq nent of C	ghts Conse	(as filed with the State Engineer in the Division of Water Resources of the ervation and Natural Resources):
		SUN V	'ALLEY	Y IM	PROVEMENT DISTRICT
9.	des	cribe the	impact	the p	ain wetlands? (If yes, please attach a preliminary delineation map and proposal will have on the wetlands. Impacts to the wetlands may require a S. Army Corps of Engineers.)
		Yes	Ø N	lo	If yes, include a separate set of attachments and maps.
10.	yes,	, and this	s is the s	secon	lopes or hillsides in excess of 15 percent and/or significant ridgelines? (Index parcel map dividing this property, Article 424, Hillside Development of the ment Code will apply.)
		Yes	Ø N	0	If yes, include a separate set of attachments and maps.
11.	subj Hyd	ject to a	avalanch Resource	nes, l e as c	eologic hazards such as active faults; hillside or mountainous areas; is it landslides, or flash floods; is it near a water body, stream, Significant defined in Article 418, or riparian area such as the Truckee River, and/or an arge
		Yes	Ø No	0	If yes, include a separate set of attachments and maps.
	Cou	es the ten enty Deve ce parcels	elopment	arcel t Cod	map involve common open space as defined in Article 408 of the Washoe de? (If so, please identify all proposed non-residential uses and all the open
		Yes	☑ No	0	If yes, include a separate set of attachments and maps.
13.	If pri	ivate road	ds are pugh the	oropo	used, will the community be gated? If so, is a public trail system easement

July 1, 2008 Page 3

	ional De [.] cular, gr	velopment	s with each additional adopted policy and code requirement of Article 434 Standards within Cooperative Planning Areas and all of Washoe County, in 50 and 200 feet of the adjacent developed properties under 5 acres and :
with		plain req	rill be the individual house pads to be brought into compliance uirements. The access road will be at grade in the center of the
5. Are t	there any	y applicabl If so, whic	e policies of the adopted area plan in which the project is located that requir ch policies and how does the project comply
	Yes	2 No	If yes, include a separate set of attachments and maps.
6. Are t that r	here any require c	/ applicabl ompliance	e area plan modifiers in the Development Code in which the project is locate ? If so, which modifiers and how does the project comply?
7. Is the Revie	e project	subject to	Article 418, Significant Hydrologic Resources? If yes, please address Specia
7. Is the Revie	e project ew Cons Yes	subject to iderations	Article 418, Significant Hydrologic Resources? If yes, please address Specia within Section 110.418.30 in a separate attachment. If yes, include a separate set of attachments and maps.

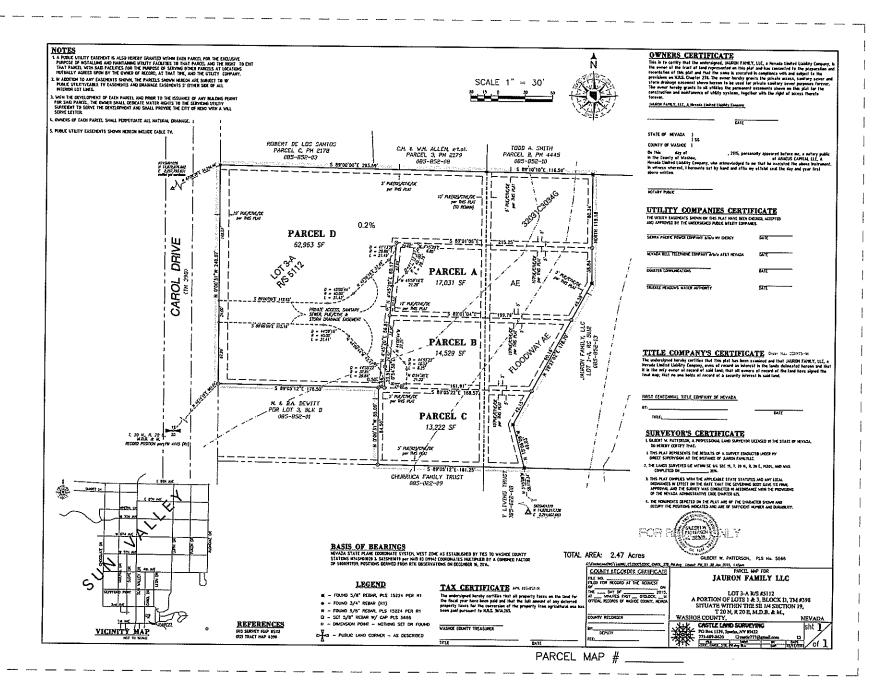
Grading

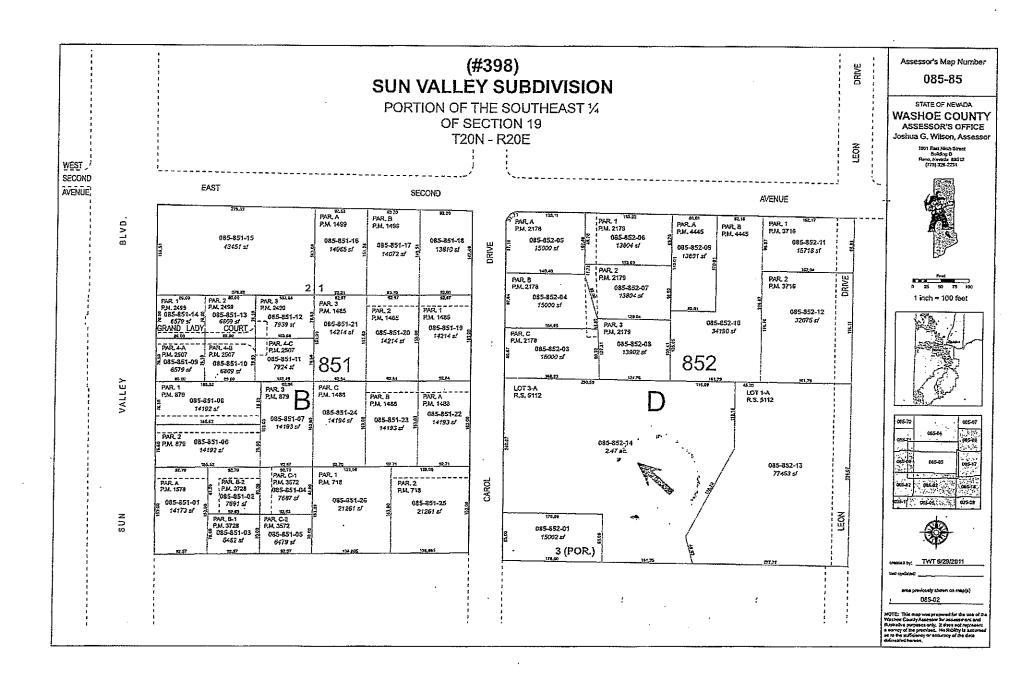
Please complete the following additional questions if the project anticipates grading that involves: (1) Disturbed area exceeding twenty-five thousand (25,000) square feet not covered by streets, buildings and landscaping; (2) More than one thousand (1,000) cubic yards of earth to be imported and placed as fill in a special flood hazard area; (3) More than five thousand (5,000) cubic yards of earth to be imported and placed as fill; (4) More than one thousand (1,000) cubic yards to be excavated, whether or not the earth will be exported from the property; or (5) If a permanent earthen structure will be established over four and one-half (4.5) feet high. If your project exceeds any of the above criteria, you shall either provide a preliminary grading and roadway design plan for review OR if these criteria are exceeded with the final construction drawings and not disclosed at the Tentative Parcel Map Application, you shall be required to apply for a special use permit for grading and you will be delayed up to three months, if approved.

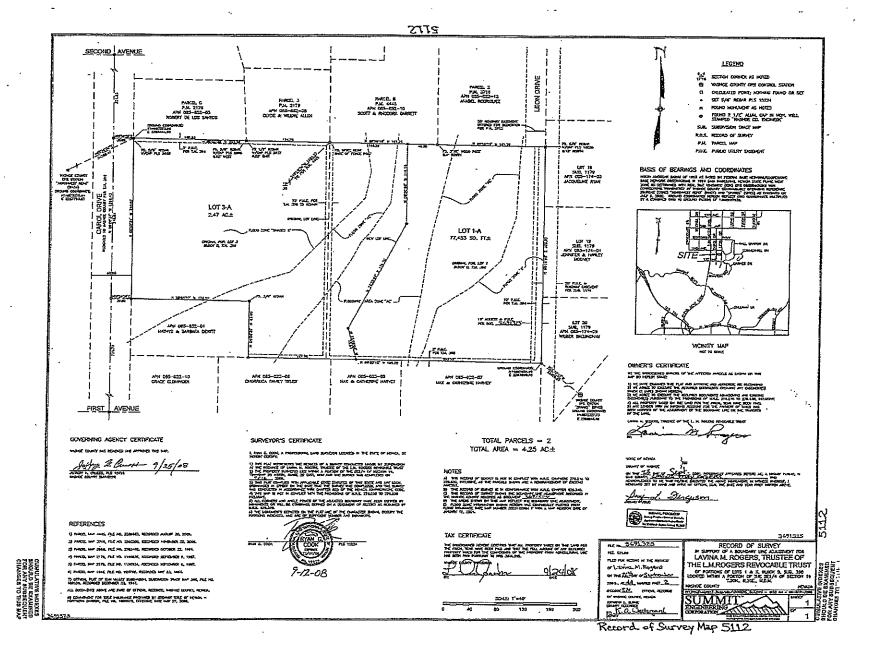
wings and not disclosed at the Tentative Parcel Map Application, you shall be required to appl a special use permit for grading and you will be delayed up to three months, if approved.
How many cubic yards of material are you proposing to excavate on site?
N/A
How many cubic yards of material are you exporting or importing? If exporting of material is anticipated, where will the material be sent? If the disposal site is within unincorporated Washow County, what measures will be taken for erosion control and revegetation at the site? If none, however you balancing the work on-site?
N/A
Can the disturbed area be seen from off-site? If yes, from which directions, and which properties o roadways? What measures will be taken to mitigate their impacts?
N/A

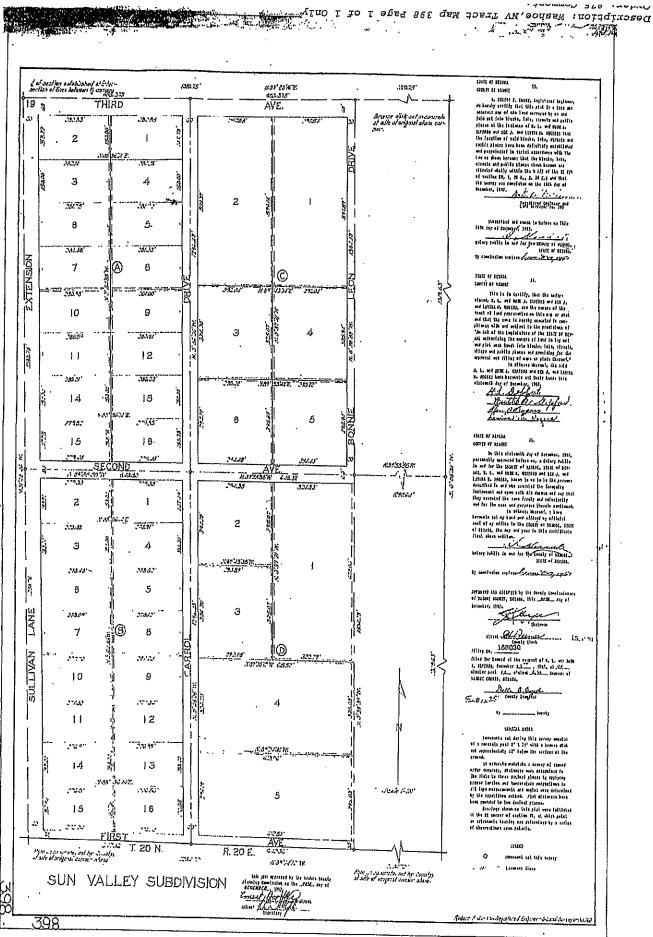
	used to prevent erosion until the revegetation is established?			
	N/A			
22.	Are you planning any berms and, if so, how tall is the berm at its highest? How will it be stabilized and/or revegetated?			
	N/A			
	Are retaining walls going to be required? If so, how high will the walls be, will there be multiple walls with intervening terracing, and what is the wall construction (i.e. rockery, concrete, timber, manufactured block)? How will the visual impacts be mitigated?			
	N/A			
·4.	Will the grading proposed require removal of any trees? If so, what species, how many, and of wha size?			
	N/A			
l				

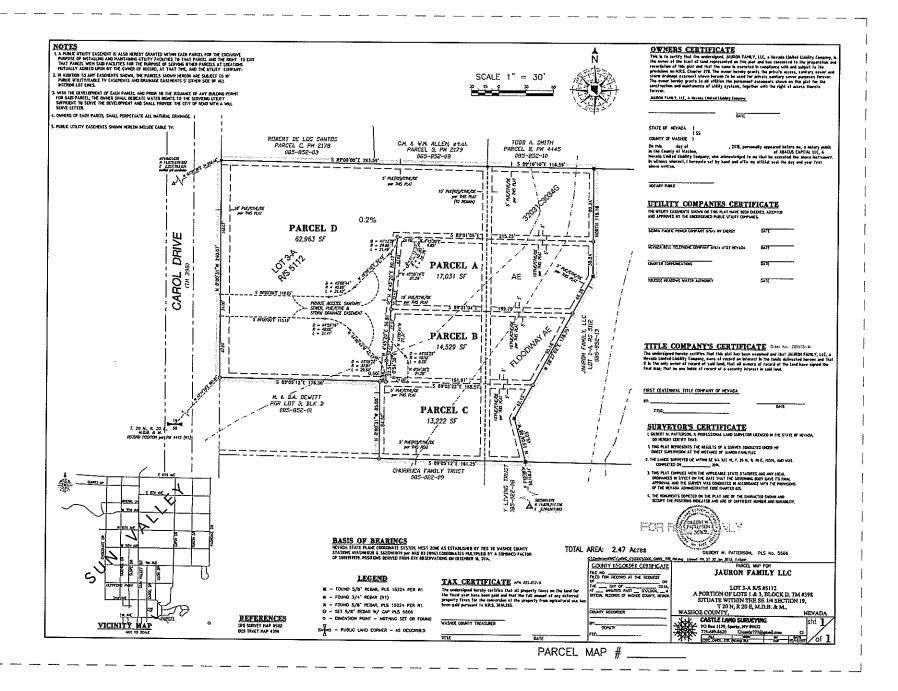
N/A		
How are you provide	ling temporary irrigation to the disturbed area?	
N/A		
you incorporated th	the revegetation plan with the Washoe Storey Conservation District? If yes, having self-suggestions?	ave
you incorporated th	the revegetation plan with the Washoe Storey Conservation District? If yes, have ir suggestions?	ave
N/A	the revegetation plan with the Washoe Storey Conservation District? If yes, have ir suggestions?	ave
N/A Surveyor:	eir suggestions?	ave
N/A	Gil Patterson, CASTLE LAND SURVEYING	ave
N/A Surveyor: Name	Gil Patterson, CASTLE LAND SURVEYING POB 1139, Sparks	ave
Surveyor: Name Address	Gil Patterson, CASTLE LAND SURVEYING	ave
Surveyor: Name Address Phone	Gil Patterson, CASTLE LAND SURVEYING POB 1139, Sparks 775-689-8620	ave
Surveyor: Name Address Phone Cell	Gil Patterson, CASTLE LAND SURVEYING POB 1139, Sparks 775-689-8620 775-224-2352	











Request to Reserve New Street Name(s) The Applicant is responsible for all sign costs.				
Applicant Information				
Name: Jauron Family LLC				
Address: 8873 Creekstone Circle				
Phone :				
Private Citizen Agency/Organization				
Street Name Requests (No more than 14 letters or 15 if there is an "i" in the name. Attach extra sheet if necessary.)				
Jauron Circle				
If final recordation has not occurred within one (1) year, it is necessary to submit a written request for extension to the coordinator prior to the expiration date of the original				
Location				
Project Name:				
Reno Sparks Washoe County Parcel Numbers: 085-852-14				
Subdivision Private Street				
Please attach maps, petitions and supplementary information.				
Approved: Date:				
Regional Street Naming Coordinator Except where noted				
Denied: Date:				
Regional Street Naming Coordinator	_			
Washoe County Geographic Information Services Post Office Box 11130 - 1001 E. Ninth Street Reno, NV 89520-0027 Phone: (775) 328-2325 - Fax: (775) 328-6133				